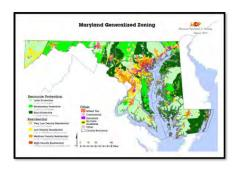
UPDATES ON PLANNING & OTHER STATE AGENCY INITIATIVES







- Maryland State Freight Plan
- Brownfield Redevelopment Assistance
- 2020 Census and 2016-2020 American Community Survey
- Generalized Zoning
- Statewide Land Use Map
- Compatible Use and Development with Military Installations











Maryland State Freight Plan









Draft Freight Plan Coordination and Update

Planning Directors' Roundtable / April 28, 2022











Freight Plan Overview

PURPOSE

To examine existing and projected conditions, build consensus, and identify policy positions, strategies, and freight projects to <u>improve freight movement</u> <u>efficiency and safety</u>

VISION

Freight travels <u>freely</u> and <u>safely</u> through a <u>modern</u>, <u>resilient</u>, and <u>interconnected</u> <u>multimodal</u> network contributing to sustainable <u>economic viability</u> and <u>growth</u> for Maryland businesses and communities.



The Infrastructure Investment and Jobs Act (IIJA) identifies 17 federally required elements for a state freight plan, including 7 new elements (compared to FAST Act) related to: truck parking, supply chains, ports, multi-state
compacts, e-commerce, military freight, and resilience-and-environmental-impacts.

Highlights of Freight Plan Needs

Freight needs and focus areas were informed by:

- Stakeholder Outreach
- Background Research
- Existing Plans/Programs
- Performance Data
- Federal Requirements

Regional Needs Maps

Details will be included with
Section 5 of the Freight Plan
based on truck parking needs,
congested routes/areas, truck
bottlenecks, and related content
shared during Milestone #2.



Safety/Security

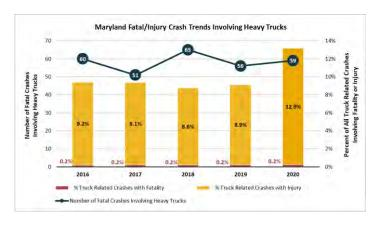
- Truck crashes
- Highway-rail crossings
- Hazardous materials
- Cybersecurity

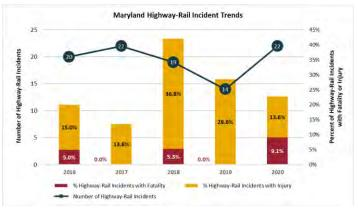
2. Technology & Operations

- TSMO, CHART, ITS
- Permitting & monitoring
- CAV, ADAS, truck platooning
- PDD, UAV, modeling/analytics

Asset Management

- **Bridge conditions**
- Pavement conditions
- Dredging
- Incident management










2012	2013	2014	2015	2016	2017	2018	2019	2020	2021
4	1	1	1	1	1	1	1	1	0
97	87	81	69	69	67	62	52	36	29
101	88	82	70	70	68	63	53	37	29
3.5%	3.0%	2.8%	2.4%	2.4%	2.4%	2.2%	1.8%	1.3%	1.0%
	4 97 101	4 1 97 87 101 88	4 1 1 97 87 81 101 88 82	4 1 1 1 97 87 81 69 101 88 82 70	4 1 1 1 1 97 87 81 69 69 101 88 82 70 70	4 1 1 1 1 1 97 87 81 69 69 67 101 88 82 70 70 68	4 1 1 1 1 1 1 97 87 81 69 69 67 62 101 88 82 70 70 68 63	4 1 1 1 1 1 1 1 97 87 81 69 69 67 62 52 101 88 82 70 70 68 63 53	4 1



4. Congestion


- Truck volumes
- Truck bottlenecks
- Truck reliability
- Multimodal reliability

5. Truck Parking

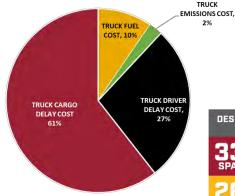
- Designated truck parking
- Undesignated truck parking
- Challenges and opportunities

6. Supply Chains

- Cargo flows and key industries
- Multimodal opportunities
- Freight land use
- Freight workforce



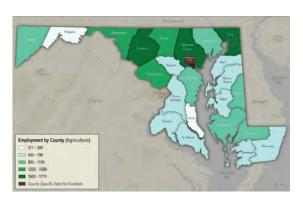


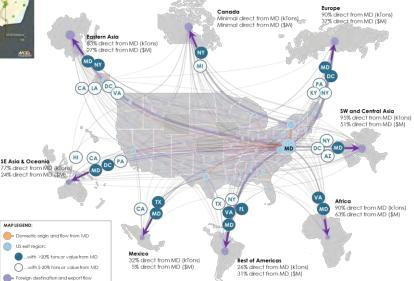












7. Ports

- Port infrastructure
- Port access & mobility
- M-95 marine highway
- Inland waterways

8. Multistate Coordination

- Multistate coalitions
- Multistate MPO coordination
- Adjoining state perspectives

THE EASTERN TRANSPORTATION COALITION



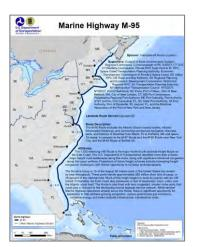




9. E-Commerce


- Trade, transportation, & warehousing
- Local planning & zoning
- Local consolidation centers
- Local curb management









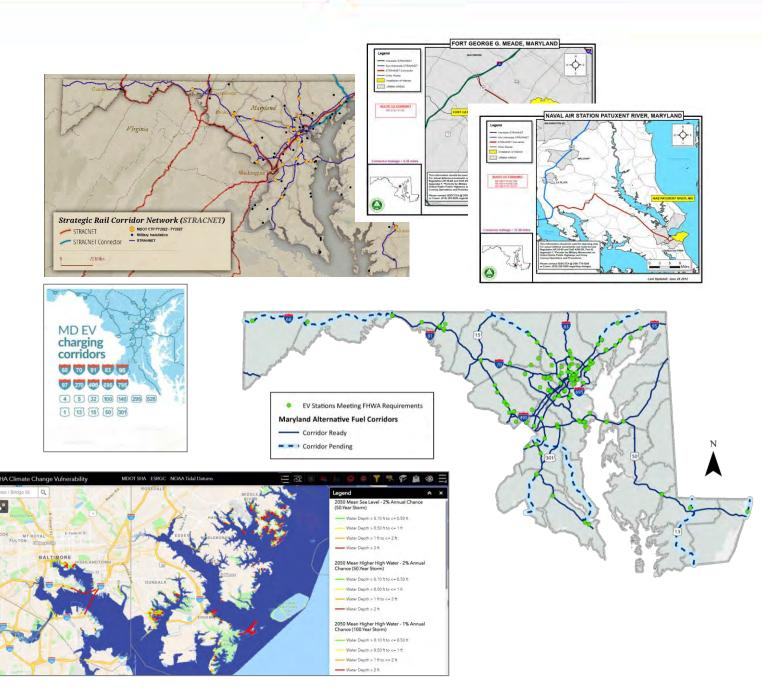


10. Military Freight

- Maryland military installations
- Strategic defense networks
- Freight project/program influences

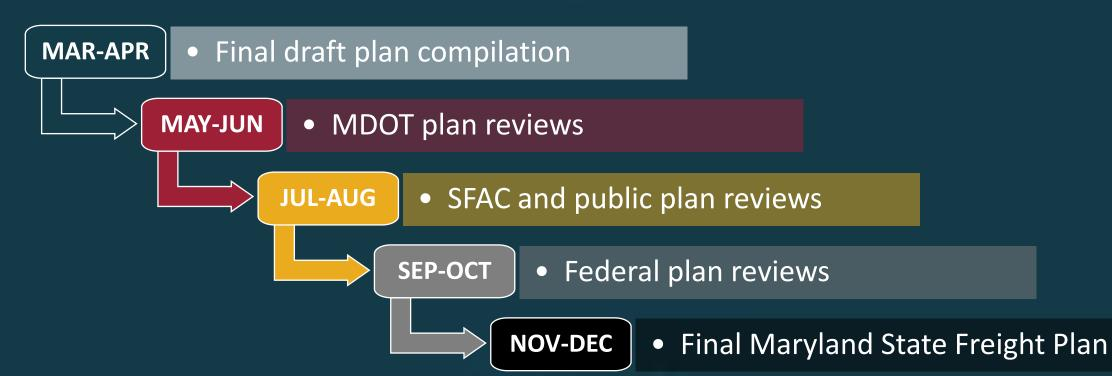
11. Resilience & Environmental

- Climate change vulnerabilities
- Emergency freight access
- Alternative & efficient energy
- Community considerations



Plan Completion Schedule







Discussion Questions

- 1. Are there other **freight focus areas** relevant to ongoing freight needs and programs in Maryland?
- 2. Are there other **implementation priorities** relevant to continuing Maryland freight planning and coordination?

For more information, please contact us at the following:

Project Websites:

State Freight Plan: https://mdot.maryland.gov/freightplan
State Rail Plan: https://www.mdot.maryland.gov/railplan

Project Email:

MDStateFreightPlan@mdot.maryland.gov

















BROWNFIELD REDEVELOPMENT ASSISTANCE

- Stay tuned for 3-4 webinars this spring on topics such as EPA grant writing assistance, additional EPA funds, and environmental due diligence for ensuring eligibility for EPA funds.
- 2022 Maryland brownfields conference
- Implementation of EPA grant for Baltimore County East Side





CENSUS AND SDC UPDATES



- --- 2020 Census
- --- Population Estimates Program
- --- American Community Survey
- --- Census Geography
- --- Economic Programs





2020 CENSUS

- Now published August 12th: Redistricting Data File (Sep. 16th)
 - Adult (18+), child, and total populations
 - Major race groups and combinations (multi-racial)
 - Total households, total housing units
 - Almost any geography you would want
 - Group Quarters Population
- Later May 2023: Demographic & Housing Characteristics (DHC)
 - The remaining characteristics:
 - Detailed age,
 - race,
 - sex,
 - Tenure (rent or own home),
 - family (or nonfamily) and relationships among people living together



POPULATION ESTIMATES PROGRAM

- Now published March: 2021 Estimates for Maryland Jurisdictions
 - Total Resident Population
 - Natural Increase (Births, Deaths)
 - Net Migration (International, Domestic)
- Later May: 2021 Estimates by Incorporated Place
 - June: 2021 Estimates for States and Counties by
 - Age
 - race
 - sex
 - Hispanic Origin





AMERICAN COMMUNITY SURVEY

- Now published March 17th: 2016-2020 ACS 5-year Estimates
 - Demographic and Comparison Profiles:
 - Available for all Census geographies except the census blocks and block groups
 - Show population, housing, economic and social characteristics
 - Maryland Legislative Districts Handbook
 - Selected Demographic, Socio-Economic, and Housing Characteristics
 - Thematic Maps based on 2012 Legislative District Boundaries
- Later ACS 2015-2019 Migration Data
 - Shows migration flows (in-, out-, and net) among and within regions
 - Shows migrations flows among the 23 counties and Baltimore City





GEOGRAPHIC PROGRAMS



- Now published 2020: Census 2020 Geographies
 - Boundary Tiger Shapefiles and Maps
 - Shapefiles available for each geography in Maryland (county, place, tract, block group and block)
 - Maps showing census tracts for each county as well as block groups
- Later- Summer 2023: Count Question Resolution (CQR)
 - If local governments identify errors in Census 2020 boundaries and/or housing unit counts, request Census to review processing errors in the Census 2020 count.
 - Corrected counts would be used as baseline for the Population Estimates Program
 - Corrected counts/boundaries would help governments plan and apply for future federal funding
 - Corrections will not change apportionment counts or redistricting data



ECONOMIC PROGRAMS

- Now published March: 2020 Bureau of Economic Analysis
 - Income and Employment Estimates by County and Region
- Later April/May: 2019 County Business Patterns
 - Count of Private-Sector Establishments and Employment by County/ Zip codes
- Later 2021 Small Area Income and Poverty Estimates (SAIPE)
 - Annual estimate of the median household income by County
 - Annual estimate of poverty and poverty rate by County





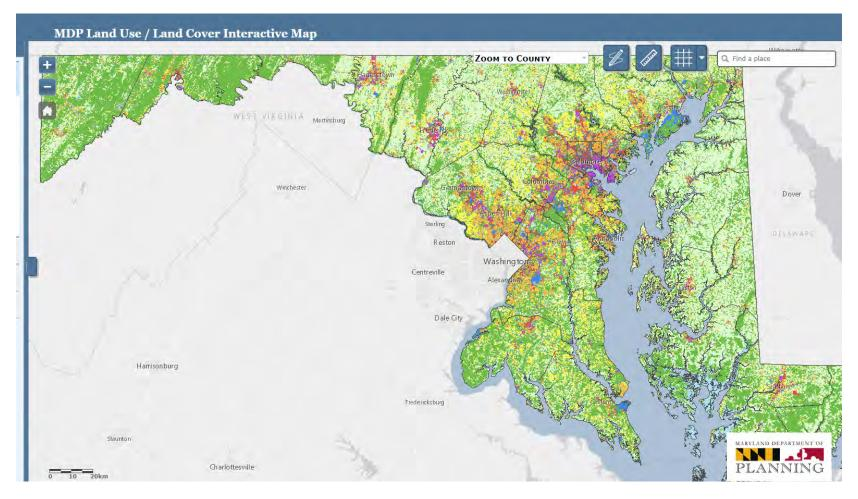
GENERALIZED ZONING UPDATES

- An online Generalized Zoning Map application will be going out for review in a few weeks
 - A simple review with a quick turn-around.
 - New data will also be accepted for updates.

 For more information, please contact Shelly Aprill at Shelly.Aprill@Maryland.gov



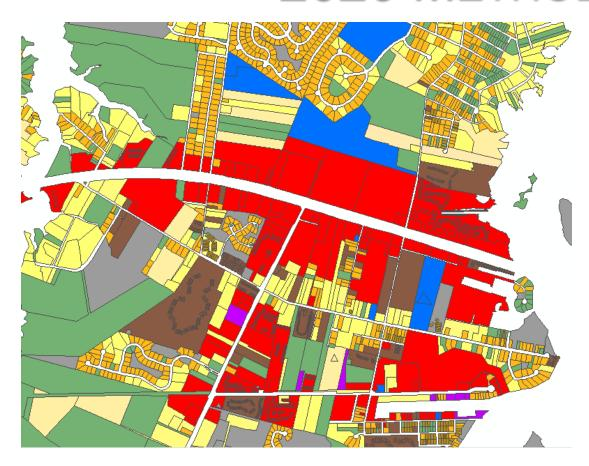
STATEWIDE LAND USE MAP UPDATE





https://planning.maryland.gov/Pages/OurWork/Land-Use/2020-land-use-map-update.aspx

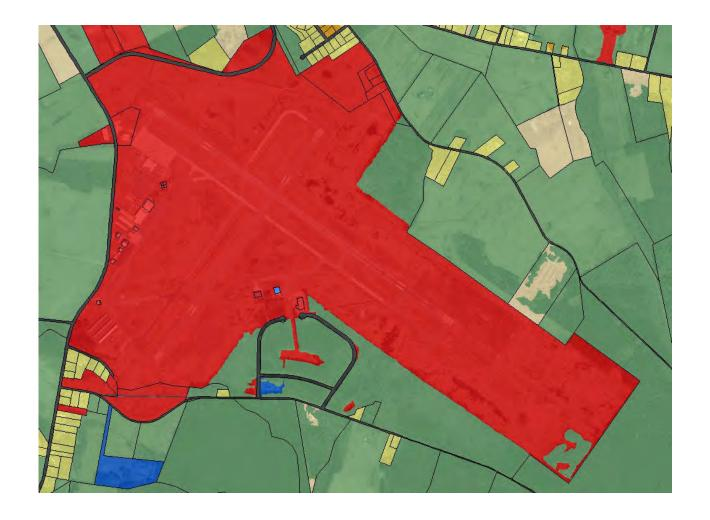
2020 METHODOLOGY STEPS



Step 1: Parcel Classification

Step 2: Statewide Rules for Developed Extent









*Images show hypothetical example. Actual land uses may differ

STATEWIDE LAND USE MAP UPDATE

- Draft outputs for six test counties under internal review
- Two review processes:
 - Classified parcels
 - Statewide rules
- Please contact Deborah Sward at <u>deborah.sward@maryland.gov</u> if interested in participating in one or both processes by 5/13
- Planning will follow up with jurisdictions regarding review schedule

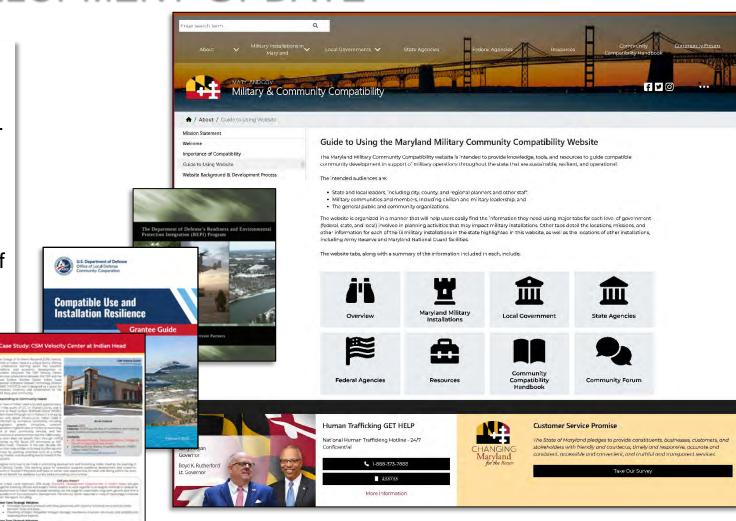
COMPATIBLE USE WEBSITE & HANDBOOK DEVELOPMENT UPDATE

Purpose

- Illustrate economic impact of the military in MD and build community engagement.
- Provide communities with tools and resources to ensure compatible use.

Resource Examples

- Installation overviews and descriptions of existing programs and partnerships in place
- Best practices for communication, coordination, and compatible land use
- Compatible Use Study guidance
- Local ordinance development guidance
- Compatibility mapping review tool

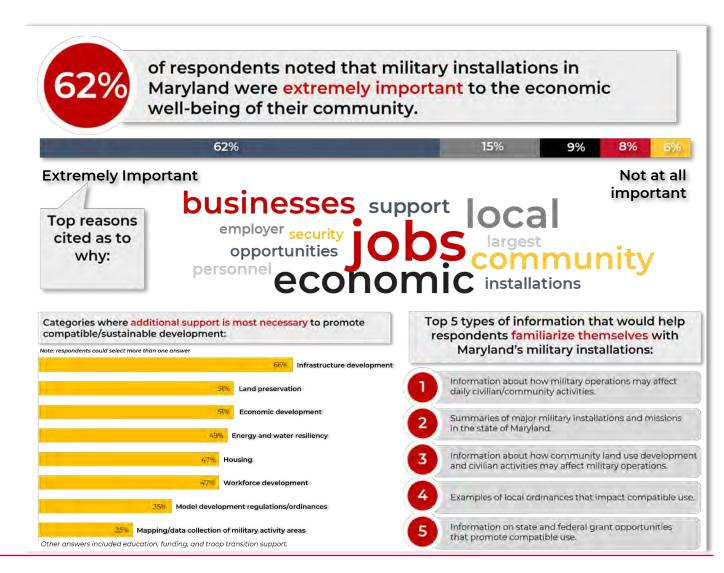




COMPATIBLE USE SURVEY RESULTS

- User Experience Survey published fall/winter 2021
- 130 responses received
- Survey provided insight into information needs, community compatibility topics that should be explored, and provided insight as to how adjacent communities interact with Maryland's military installations.

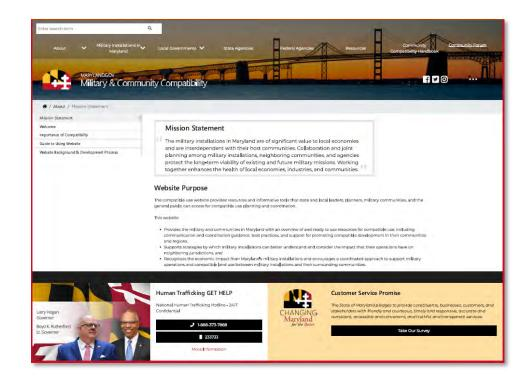
View All Survey Results





NEXT STEPS

- Complete content development & multiphase review process
 - Re-engage project stakeholders throughout the spring and share demo website and handbook for additional feedback.
 - Develop sustainability plan.
 - Final presentation to stakeholders & report




For more information, please contact Sarah Diehl (<u>sarah.diehl@maryland.gov</u>) or visit the project website at https://commerce.maryland.gov/compatibleuse



RENEWABLE ENERGY SITING PROJECT

- Purpose
 - Identifies considerations for compatible renewable energy development with military operations.
 - Provides recommendations to enhance existing coordination efforts.
 - Developed military and compatibility layers to facilitate information sharing and early coordination as part of the <u>SmartDG+ Tool</u>.
- Final Energy Siting Compatibility Study and SmartDG+ Tool integration: Spring 2022
- Supplementary report Military Assets and Considerations for Renewable Energy Development. reference information and process guide
- Project webpage will be included as part of MDP's Compatible Use website



For more information, please contact Jennifer Chiasson (jennifer.chiasson@maryland.gov) or visit the project website at https://commerce.maryland.gov/compatibleuse



CONTACTS

John JT Thomas

Assist. Dir., MDOT Off. of Plng. & Capital Prgmg.

Rail & Intermodal Freight

Ph: 410-865-1332

Email: <u>Jthomas33@mdot.maryland.gov</u>

Alfred Sundara, AICP

Manager, Projections and State Data Center

Ph: 410-767-4002

Email: Alfred.Sundara@Maryland.gov

Deborah Sward

Assist. Manager, Geospatial Data & Analysis

Ph: 410-767-4964

Email: Deborah.Sward@Maryland.gov

Sylvia Mosser, AICP

Planner, Resource Conservation & Management

Ph: 410-767-4487

Email: Sylvia.Mosser@maryland.gov

Shelly Aprill

Planner, Geospatial Data & Analysis

Ph: 410-767-4474

Email: Shelly.Aprill@Maryland.gov

Sarah Diehl

Planner, Local Assistance & Training

Ph: 410-767-4547

Email: Sarah.Diehl@Maryland.gov

